

#### **Buncombe County Farmland Preservation Program:** Priority Mapping Presented by

Avni Naik & Ariel Zijp

Agriculture & Land Resources



## Introduction

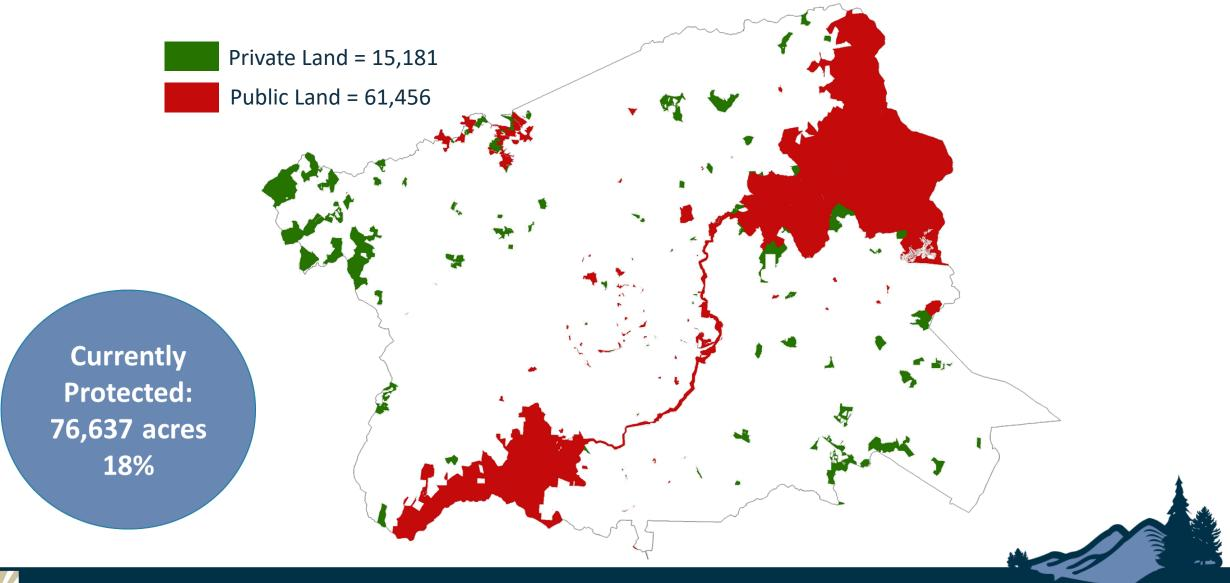
#### Goals:

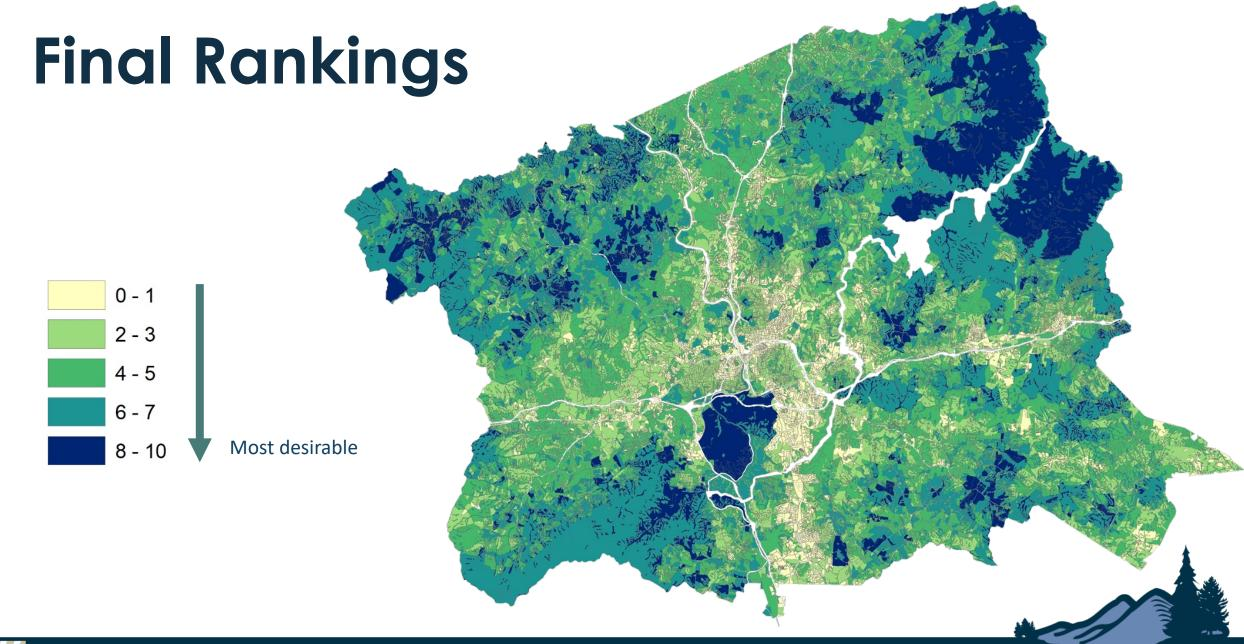
- To create a map that will serve as a guide in identifying farmland preservation priority regions in Buncombe County
- Build a more strategic approach to conservation easements and funding

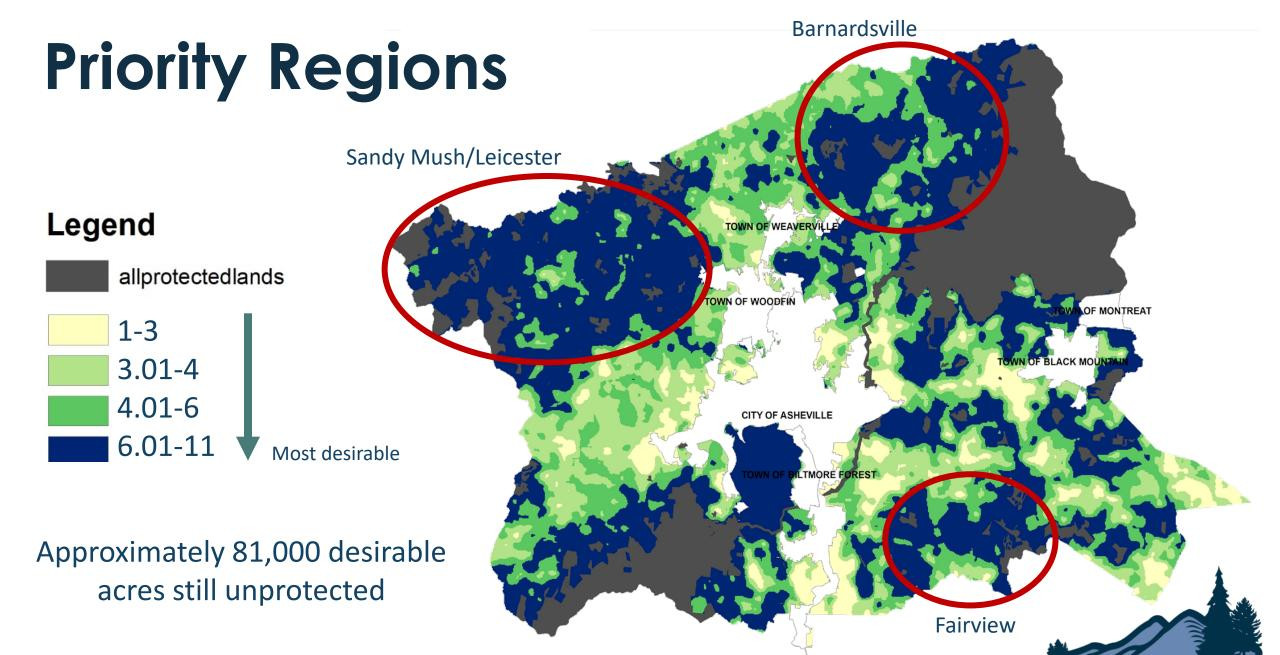
#### **Criteria:**

- 1. Proximity to Protected Lands
- 2. Soils
- 3. Parcel Size
- Proximity to Voluntary
   Agriculture Districts (VAD) and
   Enhanced Voluntary Agriculture
   Districts (EVAD)
- 5. Present-Use Value (PUV) status
- 6. Water Quality Protection

## Conserved Lands in Buncombe







## **Current Scenario**

- Previous land preservation rate was 250 acres/year at \$150,000/year
- Current land preservation rate is 850 acres/year at \$750,000/year
  - To reach 20% it would take 9 years
  - To reach 25% it would take **34** years
  - To reach 30% it would take **58** years

Currently
Protected:
76,637 acres
18%

# **Options**

- In the next 8 years
  - > 19% = 850 acres/year = \$750,000/year at current rate
  - 20% = 920 acres/year = \$1,150,000/year\*
  - $\geq$  25% = 3,550 acres/year = \$4,437,500/year\*
  - > 30% = 6,170 acres/year = \$7,712,500/year\*
  - > 37% = all desirable property = 10,125 acres/year = \$10,125,000/year\*

\*Based on \$1,000/acre

Currently preserving 850 acres/year

## Vision

- ✓ Joint Open Space Plan
- ✓ Integration of:
  - ✓ Comprehensive Plan
  - ✓ Priority Regional Mapping
  - ✓ Recreation Services
  - ✓ Public Lands